A NEW MAP OF STANDARDIZED TERRESTRIAL ECOSYSTEMS OF AFRICA



















Major contributors to this publication include:

The Association of American Geographers is a nonprofit scientific and educational society with a membership of over 10,500 individuals from more than 60 countries. AAG members are geographers and related professionals who work in the public, private, and academic sectors to advance the theory, methods, and practice of geography. This booklet is published by AAG as a special supplement to the African Geographical Review.

The U.S. Geological Survey (USGS) was created in 1879 as a science agency charged with providing information and understanding to help resolve complex natural resource problems across the nation and around the world. The mission of the USGS is to provide relevant, impartial scientific information to 1) describe and understand the Earth, 2) minimize loss of life and property from natural disasters, 3) manage water, biological, energy, and mineral resources, and 4) enhance and protect our quality of life.

NatureServe is an international conservation nonprofit dedicated to providing the scientific basis for effective conservation action. NatureServe's network in the Americas includes more than 80 member institutions that collect and maintain a unique body of scientific knowledge about the species and ecosystems. The information products, data management tools, and biodiversity expertise that NatureServe's scientists, technologists, and other professionals provide help meet local, national, and global conservation needs.

The Regional Centre for Mapping of Resources for Development (RCMRD) was established in Nairobi, Kenya in 1975 to provide quality Geo-Information and allied Information Technology products and services in environmental and resource management for sustainable development in our member countries and beyond. RCMRD is an inter-governmental organization and currently has 18 contracting Member States in the Eastern and Southern Africa Regions.







© Association of American Geographers, 2013 1710 16th Street NW, Washington, DC 20009-3198 • www.aag.org All rights reserved.

Published by the Association of American Geographers (AAG) in collaboration with the United States Geological Survey (USGS), and the African Specialty Group of the AAG. The first author is responsible for the choice and the presentation of the material contained in this publication, and any opinions expressed do not necessarily reflect the views or policies of the publisher, AAG.

ISBN 978-0-89291-275-9

Cover design: Douglas Spencer (USGS) and Rebecca Pendergrast (AAG)

Citation: Sayre, R., P. Comer, J. Hak, C. Josse, J. Bow, H. Warner, M. Larwanou, E. Kelbessa, T. Bekele, H. Kehl, R. Amena, R. Andriamasimanana, T. Ba, L. Benson, T. Boucher, M. Brown, J. Cress, O. Dassering, B. Friesen, F. Gachathi, S. Houcine, M. Keita, E. Khamala, D. Marangu, F. Mokua, B. Morou, L. Mucina, S. Mugisha, E. Mwavu, M. Rutherford, P. Sanou, S. Syampungani, B. Tomor, A. Vall, J. Vande Weghe, E. Wangui, and L. Waruingi. 2013. A New Map of Standardized Terrestrial Ecosystems of Africa. Washington, DC: Association of American Geographers. 24 pages.

A New Map of Standardized Terrestrial Ecosystems of Africa

Roger Sayre, United States Geological Survey, Reston, Virginia, USA

Patrick Comer, NatureServe, Boulder, Colorado, USA

Jon Hak, NatureServe, Boulder, Colorado, USA

Carmen Josse, NatureServe, Arlington, Virginia, USA

Jacquie Bow, NatureServe, Arlington, Virginia, USA

Harumi Warner, United States Geological Survey, Denver, Colorado, USA

Mahamane Larwanou, African Forest Forum, Nairobi, KENYA

Ensermu Kelbessa, Addis Ababa University, Addis Ababa, ETHIOPIA

Tamrat Bekele, Addis Ababa University, Addis Ababa, ETHIOPIA

Harald Kehl, Berlin Technical University, Berlin, GERMANY

Ruba Amena, University of Juba, Juba, SOUTH SUDAN

Rado Andriamasimanana, University of Antananarivo, Antananarivo, MAD-AGASCAR

Taibou Ba, Centre de Suivi Ecologique, Dakar, SENEGAL Laurence Benson, United States Geological Survey, Reston, Virginia, USA

Timothy Boucher, The Nature Conservancy, Arlington, Virginia, USA

Matthew Brown, The Nature Conservancy, Arlington, Virginia, USA

Jill Cress, United States Geological Survey, Denver, Colorado, USA

Oueddo Dassering, Veterinary and Zootechnology Research Laboratory, Farcha, CHAD

Beverly Friesen, United States Geological Survey, Denver, Colorado, USA

Francis Gachathi, Kenya Forest Research Institute, Nairobi, KENYA

Sebei Houcine, Agricultural College of Mograne, Mograne, TUNISIA

Mahamadou Keita, Regional Center for Training in Aerospace Surveys, Osun State, NIGERIA

Erick Khamala, Regional Center for Mapping of Resources for Development, Nairobi, KENYA

Dan Marangu, Department of Resource Surveys and Remote Sensing, Nairobi, KENYA

Fredrick Mokua, Regional Center for Mapping of Resources for Development, Nairobi, KENYA Boube Morou, University of Maradi, Maradi, NIGER

Ladislav Mucina, Curtin University of Technology, Perth, AUSTRALIA

Samuel Mugisha, Makerere University, Kampala, UGANDA

Edward Mwavu, Makerere University, Kampala, UGANDA

Michael Rutherford, South African National Biodiversity Institute, Claremont, SOUTH AFRICA

Patrice Sanou, Centre SIGET, Ouagadougou, BURKINA FASO

Stephen Syampungani, Copperbelt University, Kitwe, ZAMBIA

Bojoi Tomor, University of Juba, Juba, SOUTH SUDAN

Abdallahi Ould Mohamed Vall, Teachers' College of Nouakchott, Nouakchott, MAURITANIA

Jean Pierre Vande Weghe, Wildlife Conservation Society, Libreville, GABON

Eunice Wangui, Regional Center for Mapping of Resources for Development, Nairobi, KENYA

Lucy Waruingi, African Conservation Center, Nairobi, KENYA

The authors represent 37 experts from 18 countries who collaborated to produce the maps and ecosystems classification contained herein. Every author made a significant intellectual, data, and/or analytical support contribution to the work, in addition to participating in the development and review of the document. The invited African ecosystem scientists and vegetation geographers were knowledgeable

about the types and distributions of vegetation in their countries and frequently across larger regions, and shared maps and data on the locations of ecosystems. Their dedication to this work, which they perceived as a welcome attempt to unify thinking about African ecosystems and vegetation across the entire continent, was moving, and is much appreciated.



A New Map of Standardized Terrestrial Ecosystems of Africa

Abstract

Terrestrial ecosystems and vegetation of Africa were classified and mapped as part of a larger effort and global protocol (GEOSS – the Global Earth Observation System of Systems), which includes an activity to map terrestrial ecosystems of the earth in a standardized, robust, and practical manner, and at the finest possible spatial resolution. To model the potential distribution of ecosystems, new continental datasets for several key physical environment datalayers (including coastline, landforms, surficial lithology, and bioclimates) were developed at spatial and classification resolutions finer than existing similar datalayers. A hierarchical vegetation classification was developed by African ecosystem scientists and vegetation geographers, who also provided sample locations of the newly classified vegetation units. The vegetation types and ecosystems were then mapped across the continent using a classification and regression tree (CART) inductive model, which predicted the potential distribution of vegetation types from a suite of biophysical environmental attributes including bioclimate region, biogeographic region, surficial lithology, landform, elevation and land cover. Multi-scale ecosystems were classified and mapped in an increasingly detailed hierarchical framework using vegetation-based concepts of class, subclass, formation, division, and macrogroup levels. The finest vegetation units (macrogroups) classified and mapped in this effort are defined using diagnostic plant species and diagnostic growth forms that reflect biogeographic differences in composition and sub-continental to regional differences in mesoclimate, geology, substrates, hydrology, and disturbance regimes (FGDC, 2008). The macrogroups are regarded as meso-scale (100s to 10,000s of hectares) ecosystems. A total of 126 macrogroup types were mapped, each with multiple, repeating occurrences on the landscape. The modeling effort was implemented at a base spatial resolution of 90 m. In addition to creating several rich, new continent-wide biophysical datalayers describing African vegetation and ecosystems, our intention was to explore feasible approaches to rapidly moving this type of standardized, continent-wide, ecosystem classification and mapping effort forward.

n 2005, a consortium of nations, the Group on Earth Observations (GEO), convened and created the Global Earth Observation System of Systems (GEOSS). GEOSS is an intergovernmental protocol aimed at promoting and facilitating the use of earth observations, both in-situ and remotely-sensed, for societal benefit. GEOSS is programmatically organized into nine societal benefit areas (ecosystems, biodiversity, weather, disasters, health, water, energy, climate, and agriculture). The ecosystems societal benefit area includes a task (EC-01-C1) to develop a standardized, robust, and practical classification and map of global ecosystems (Sayre et al., 2007). This task is currently described in the GEOSS 2012-2015 work plan.¹ It was originally commissioned in the initial framework GEOSS ten year work plan.² The methodology for producing these standardized terrestrial ecosystems has previously been implemented for South America (Sayre et al., 2008) and the United States (Sayre et al., 2009) and was adapted for Africa as described below.

Numerous ecological regionalizations of Africa exist.

Notable among them are the biogeographical provinces of Udvardy (1975), the pioneering work of Frank White (1983) to map phytochorological regions (based on the number of endemic species), the phytogeographic maps (floristic regions) of Takhtajan (1986), and more recently the terrestrial ecoregions of Bailey (1998) and the World Wildlife Fund (Burgess et al., 2004). These interpretive efforts, drawing extensively upon expert knowledge and intuitive boundary demarcation, have considerably advanced the understanding of African ecogeography. A potential vegetation map extending White's (1983) chorological emphasis in greater detail across seven east African countries has been produced as part of a seven volume monograph series and atlas (Lillesø et al., 2011). Remote sensing-derived maps of regional and global land cover such as those from the Africover (FAO, 1997), Global Land Cover 2000 (Mayaux et al., 2006) and the GlobCover 2005 (Bicheron at al., 2006) products have similarly provided increasingly quantitative and finer spatial resolution characterizations of vegetation cover for Africa. The work described herein represents a new effort to model African ecosystem distributions across the entire continent at a 90m base resolution using physical environment data and geospatial statistics.

Modeling Approach

Terrestrial vegetation occurs in response to the physical characteristics of the environment, evolutionary and biogeographic history, and historical manipulation of land by humans. We define a local scale terrestrial ecosystem as an area characterized by spatially co-occurring vegetation assemblages that share a common ecological gradient, substrate, or process (Comer et al., 2003). The GEOSS approach to modeling ecosystems is to map the biophysical settings across landscapes, and then associate described vegetation types to those unique biophysical areas. A vegetation classification is used as a set of *a priori* concepts to provide labels that will be associated with the physical environments for spatial modeling (i.e. a map product). Previous GEOSS-related terrestrial ecosystem modeling efforts for South America (Savre et al., 2008) and the conterminous United States (Sayre et al., 2009) relied heavily on existing detailed vegetation classifications and expert-derived, attribution-based "rulesets" to accomplish the labeling step. In Africa, however, a continent-wide, detailed, fine thematic resolution vegetation classification reflecting major vegetation composition was lacking, and was therefore specifically developed for this effort. Thirty seven experts from eighteen countries developed the classification as a rich and comprehensive multi-level hierarchical list and description of African vegetation types. Subsequently, these experts provided thousands of field-based sample locations where these vegetation types were known to occur. The sample locations were then used as input data to the inductive modeling, which was accomplished using a classification and regression tree (CART) approach (Breiman et al., 1984).

The classification and regression tree approach is a data mining method to identify explanatory patterns between field samples and mapped environmental datalayers. The mapped layers may describe either categorical or continuous variables, and relating them to the response variable has been shown to be a powerful technique for ecological analysis and habitat mapping (De'ath and Fabricus, 2000; Lowry et al., 2007). The model analyzes the suite of biophysical parameters (including elevation, landforms, lithology, bioclimate, and regional phytogeography) at each sample location of a vegetation type, and then constructs a regression relationship between the independent environmental predictor variables and the dependent variable, the labeled vegetation type sample. The model then recursively partitions all space into a "most probable vegetation type" for each pixel. The CART software used is the See5TM (RuleQuest Research) program, which iterates each model run ten times (boosting function of ten). Each successive iteration removes model relationships with the lowest predictive power.

The resulting map depicts the potential distribution of all ecosystem types, representing the probable distribution relative to major 'natural' explanatory variables, and in the absence of human disturbance. Many of the mapped locations of ecosystems will have been converted to development or agriculture. A map of current ecosystems and land use/land cover could be derived from the potential ecosystems map with the inclusion of additional information on human-altered landscapes; however, mapping current ecosystem distributions was outside the scope of this effort.

Vegetation Classification

<u>The draft African vegetation classification that was</u> <u>produced³</u> (Appendix) is preliminary, but builds on existing work (e.g. Mucina and Rutherford, 2006) and should be considered as a starting point to a more robust hierarchical vegetation classification and description for Africa. The classification could be improved with the addition of new vegetation units (including sample locations) and detailed descriptions at each level of the proposed hierarchy.

The criteria used for vegetation classification are the basis of the United States National Vegetation Classification (FGDC 2008) (http://www.esa.org/vegweb/). The classification logic distinguishes different vegetation types based on five criteria: dominant growth forms, diagnostic growth forms, dominant species, diagnostic species, and compositional similarity (FGDC 2008; Mueller-Dombois and Ellenberg, 1974). Physiognomic and structural criteria include (1) Diagnostic combinations of growth forms; (2) Ecological patterns of either dominant growth forms or combinations of growth forms (growth forms of similar ecological (habitat) and dynamic significance, or growth forms of similar geographical distribution), and (3) Vertical stratification (layering) of growth forms (complexity in structure as produced by arrangement of growth forms). Floristic criteria include (1) Diagnostic combinations of species (differential and character species, constant species, dominant species), (2) Ecological combinations of species (indicator species of similar ecological (habitat) and/or dynamic significance, species of similar geographical distribution), and (3) Vertical stratification (layering) of species (species patterns found in the dominant growth forms or strata, species patterns found between strata (overstory/understory). Classification units were also established to describe the very sparsely vegetated (and predominantly unvegetated) desert landscapes, in order to provide a comprehensive, ecologically-based map legend.

Biophysical Settings – Landforms, Lithology, and Bioclimates

To characterize the general biophysical settings which give rise to and contextualize the vegetation types, we developed raster surface models of landforms, lithology, and bioclimate for the entire continent. These datalayers were subsequently used as the explanatory variables in the CART analysis.

Landforms - We used the 90 m NASA/NGA shuttle radar topographic mission (SRTM) digital elevation model as source data for the characterization of regional phys-

A Note About the Maps

The continent-wide maps were developed with standard ESRI

data on country boundaries.

These boundaries should only be

interpreted as illustrative, and are

not to be construed as legally

descriptive in any sense. More-

over, the mapping of the input

layers was in an advanced state

prior to the emergence of South

Sudan as an independent nation,

and do not therefore depict South

Sudan. The final ecosystems

map, however, does depict both

Sudanese nations.

iography in seven landform classes (Figure 1). The landform mapping methodology (modified from True, 2002) was based on an analysis of slope and local relief, and is described in Savre et al., 2009. Local relief was calculated over a 1 km² cell moving window. Slope was classified as gently sloping or not gently sloping using a threshold value of 8%. Local relief is classified into five classes (0-15m, 16-30m, 31-90m, 91-150m, and >150m). Slope classes and relief classes were subsequently combined to produce seven land surface form classes (smooth plains, irregular plains, escarpments, hills, breaks/foothills, low mountains, and high mountains/deep canyons).

Lithology - Substrate type is an im-

portant determinant of vegetation distribution (Kruckeberg, 2002). To create a continental map of surficial lithology (Figure 2), we compiled information from existing characterizations of geology and rock type at continental, regional, and national scales. The African surficial lithology map is a compilation and reclassification of twelve geology, soil and lithology databases derived from global (Geologic Data Systems, 2008), regional (FAO et al., 2009) and national (FAO, 2003; DuPuy and Moat, 1998) sources.⁴

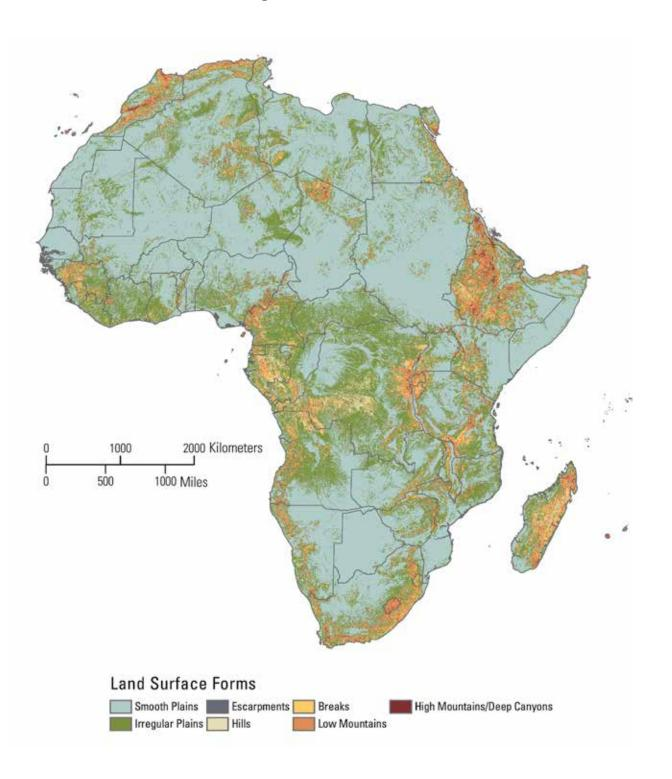
All units from these data sources were compiled and reclassified into one of nine bedrock types (carbonate, karst, non-carbonate sedimentary, metasedimentary, alkaline intrusive volcanic, acidic intrusive volcanic, metamorphic intrusive, ultramafic, extrusive volcanic) or one of ten unconsolidated surficial materials (colluvium, hydric organics, aeolian sediments, alluvial fan, fluvial sediments, alluvial beach or dune, alluvial saline, alluvial gypsum, other alluvial, and volcanic ash, tuffs, and mudflows). It is recognized that lithological variation within surface depositional types is possible, but the data did not permit further differentiation of lithological substrate.

Bioclimates - To characterize African bioclimate regions (Figure 3), we used 1 km spatial resolution temperature and precipitation data from the global WorldClim dataset (Hijmans, et al., 2005) and the global bioclimatology model developed by Rivas-Martinez (Rivas-Martinez and Rivas y Saenz, 2007) to map 29 isobioclimates. These isobioclimate regions are areas of relatively homogenous

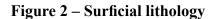
temperature and precipitation regimes, and were constructed from a thermotypes layer (Figure 4) and an ombrotypes layer (Figure 5). Thermotypic regions are areas with a relatively homogenous temperature regime, and ombrotypic regions are areas of relatively homogenous precipitation regime (Rivas-Martinez and Rivas y Saenz, 2007).

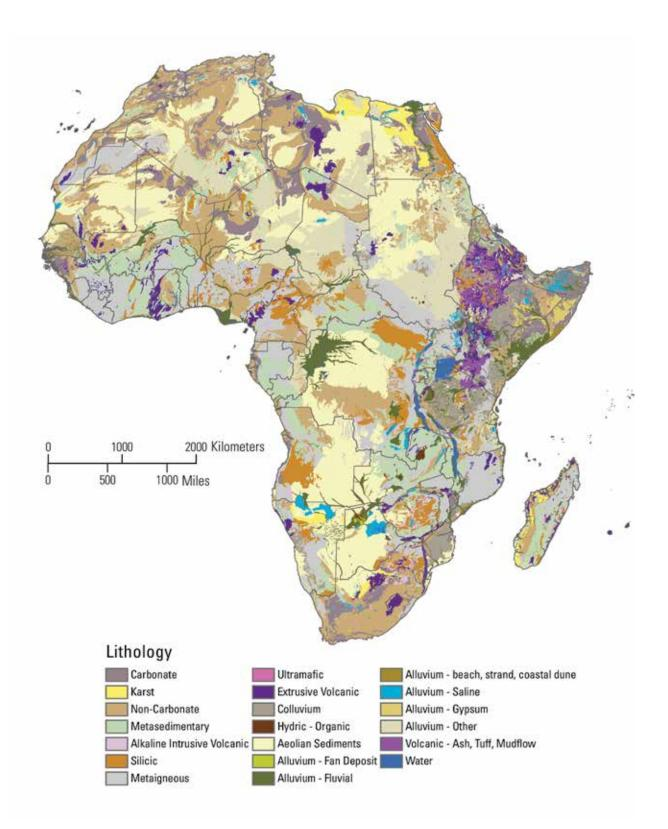
All physical environment datalayers were resampled to a 90 m base resolution and reconciled to a new, 90 m African coastline raster datalayer developed specifically for this effort. The coastline dataset was originally developed as a raster dataset at a 30 m spatial resolution, which was subsequently generalized to 90 m. It was created by acquiring the

most recent and cloud free Landsat images from the coastline of the entire study area. A total of 435 Landsat images were obtained for analysis. The coastline extraction modeling was implemented using image processing software. The extraction process uses analyst-supplied threshold criteria for interpretation of coastlines, rivers, and estuaries based on visual interpretation. During the coastline tracing routine, river widths were "jumped" at a visual threshold value of approximately 2-3 pixels (60-90 meters). The 30 m Africa coastline datalayer (in both raster and vector formats) is likely the most detailed, highest resolution shoreline datalayer yet developed. It is presented in Figure 6, with an inset graphic depicting the extraction of coastline from a Landsat image.









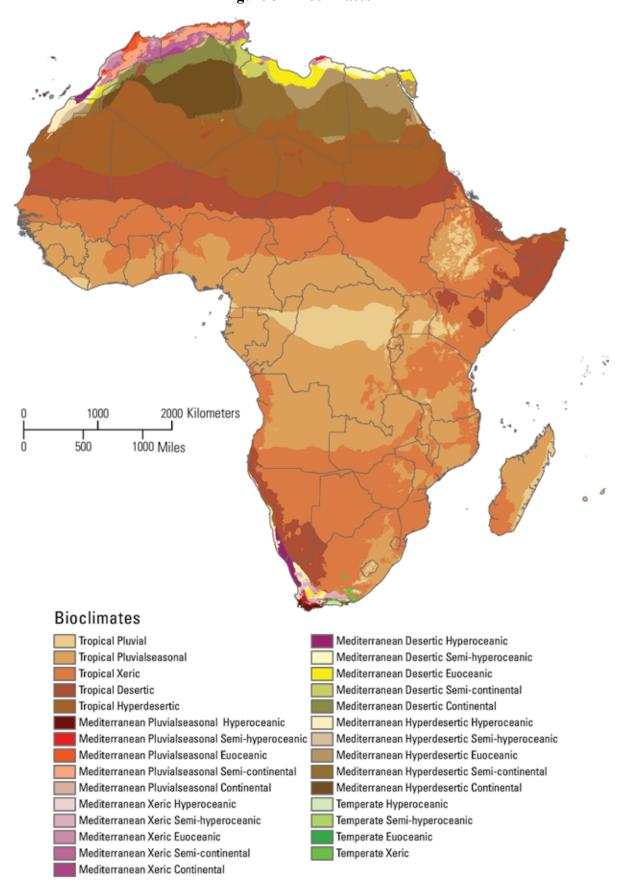
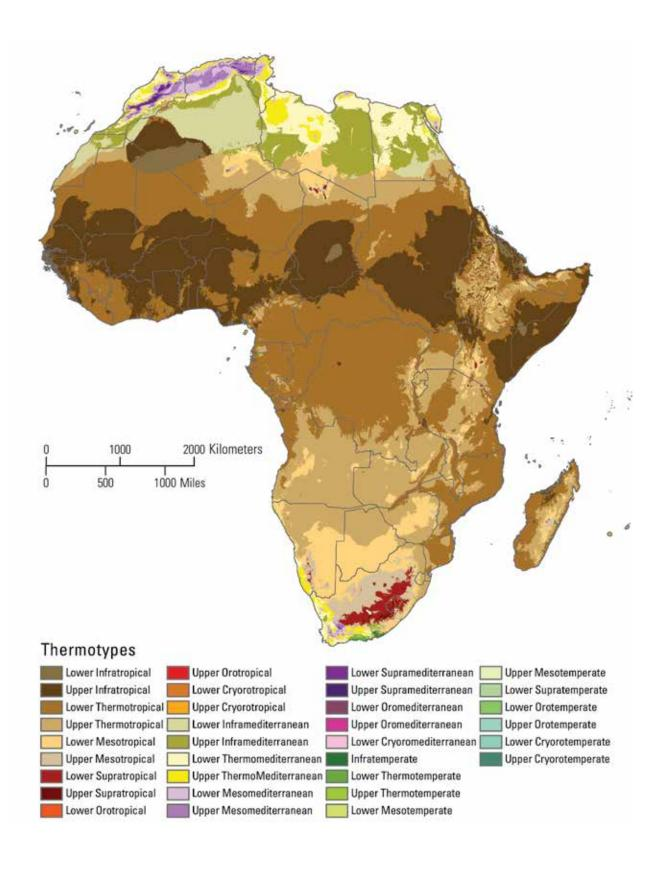
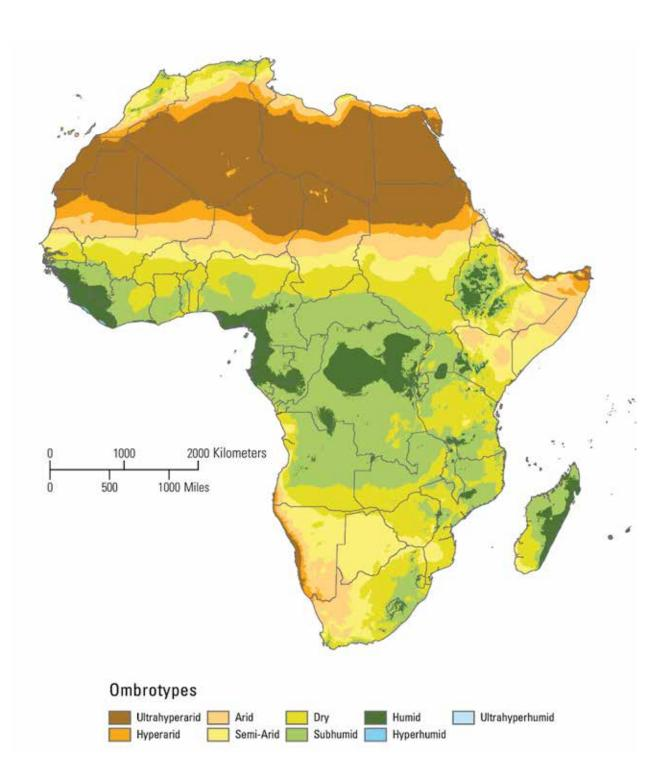


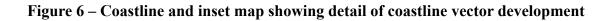
Figure 3 - Bioclimates

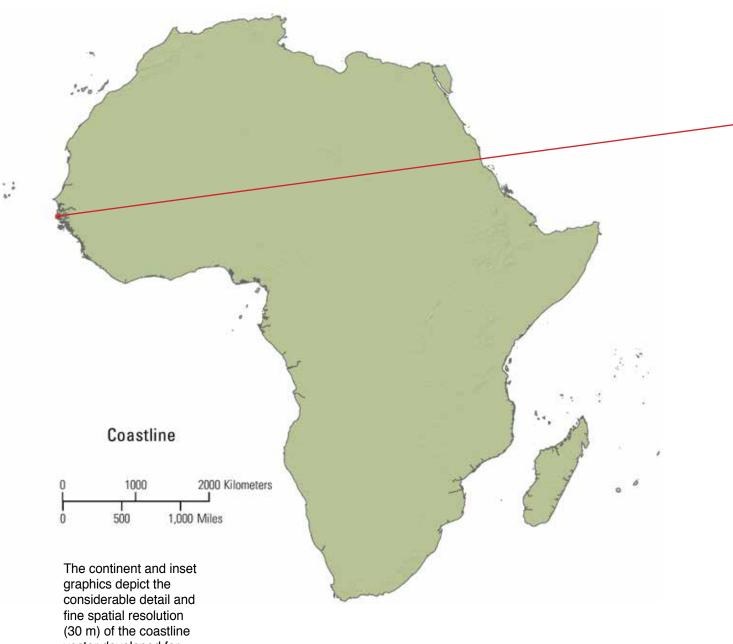




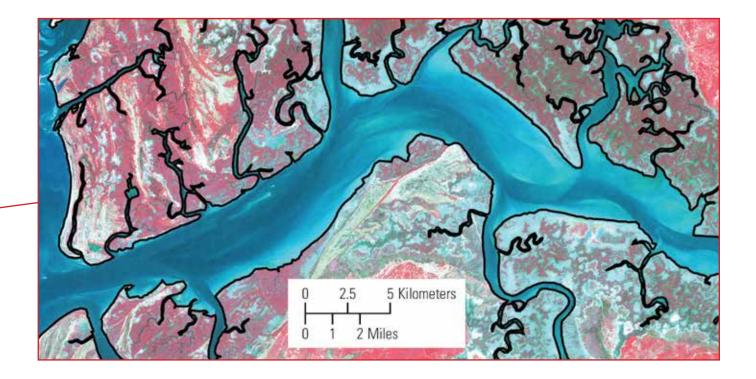








vector developed for this study.



Phytogeographic Regions

In addition to characterizing the physical environment, we also developed a generalized phytogeographic regions layer (Figure 7) as another input to the classification and regression tree approach. Including a general biogeography layer in the model facilitates the separation of similar vegetative growth forms that occur in different geographic areas. For example, tropical rain forests occur in both the Congo and in Madagascar, but vary compositionally and structurally. The phytogeographic regions layer in the CART model allows a more efficient geographic allocation of vegetation types.

The general phytogeographic regions layer was developed as an aggregation and reconciliation of World Wildlife Fund's ecoregions (Burgess et al., 2004), White's (1983) and Takhtajan's (1986) phytogeography maps, and Bailey's (1998, 2009) sub-continental climate and physiographic regions. Twenty generalized phytogeogeographic regions were delineated using the WWF ecoregions as the "building blocks" in the aggregation process, and subsequently manually adjusting those boundaries using climatic/physiographic data.

It is important to note here that our approach to delineating terrestrial ecosystems emphasizes the distribution of unique vegetation assemblages in their biophysical settings. Our characterization of the biophysical context includes the climate regime (ombrotypes and thermotypes) and the geomorphology (lithology and landforms). We recognize that other environmental factors (e.g. surface moisture potential, Sayre et al., 2009) have been used to characterize the biophysical context in which vegetation exists, and could be incorporated into future modeling efforts. It is also important to note that while phytogeography is an important component of our ecosystem mapping approach, zoogeography was not incorporated. As a result, the ecosystem units mapped herein, while very appropriate for understanding vegetation distributions, may not be as appropriate for understanding the distribution of fauna. The utility of these vegetation emphasizing ecosystems for animal habitat studies remains to be determined.

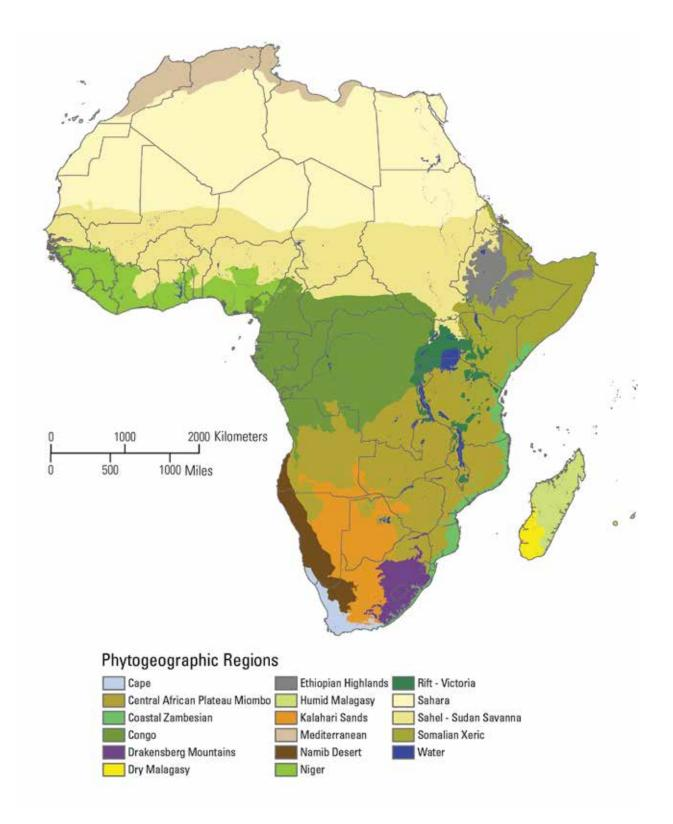


Figure 7 – Phytogeographic regions

Ecosystem Modeling Results

The input layers described and depicted above for landforms, lithology, bioclimates, thermotypes, ombrotypes, and biogeographic regions were used as predictor variables in the CART analysis. In addition to their utility for predicting ecosystem distributions, these datalayers have considerable potential in and of themselves for a variety of other applications ranging from agricultural planning to biodiversity analysis. With the exception of the biogeographic regions layer, which is a generalization of existing ecoregional datalayers, each input layer represents the finest spatial and classification (thematic) resolution, continent-wide dataset yet available for that theme.

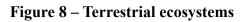
For the CART analysis, these layers, as well as several additional layers (DEM, slope, aspect, thermotype and ombrotype) were used as predictor datasets. Point samples representing 32,078 known locations of the newly described vegetation types were used in the analysis. The modeling approach for the continent was divided into a sub-Saharan (24,366 point samples) and Madagascar (5,388 point samples) regional subset, and a Northern African and Mediterranean (2,324 point samples) subset. For the Northern African and Mediterranean analysis, a 150 m spatial resolution Landsat 7-derived satellite image mosaic (http://www.earthsat.com/NaturalVue/) was used as a CART input, in addition to the biophysical settings datasets, to distinguish among sparsely vegetated ecosystems.

The point samples were either provided by experts based on their knowledge of vegetation distributions, or derived from high quality existing maps where the mapped vegetation types were first reconciled to the newly described classification units at each level of the classification hierarchy. CART analysis was implemented sequentially for each level in the hierarchy, starting with the coarsest level (class), and finishing at the finest level (macrogroup type). Results obtained from modeling at each hierarchical level were then used as a predictor layer for modeling the next, more detailed, level of classification. Selected point samples were held out of each modeling run for subsequent use in map validation. The number and type of input layers used in the CART analvsis were adjusted following each model run to improve robustness.

The model output, potential ecosystems, is not readily amenable to classical model validation as it represents the potential of the landscape to support vegetation assemblages, for which reference standards for Kappa statistics-based comparison analyses are lacking. The limited number of sample points, and uncertainty in known locations of the sample points that were used, also precludes a rigorous assessment of classification and map accuracy. The internal model performance was assessed by professional review and examination of the training data. The two regional models (sub-Sahara plus Madagascar, and North Africa) each had adequate to good internal model validation, with 12.5% and 2.2% error, respectively, in training point self-validation. The addition of the Landsat mosaic as a CART input for the North Africa model was a substantial contributor to model performance improvement.

The results of the mapping for the finest hierarchical level of ecosystems (vegetation macrogroups) are shown in Figures 8 (map) and 9 (legend) on Pages 16-17. A total of 163 macrogroup types were identified and described as potential ecosystem mapping units (Appendix). Of these, 126 ecosystems were mapped. For the 37 ecosystems that were described but not mapped, either the number of samples for the modeling was inadequate, very similar systems were not distinguished in the modeling, or the ecosystem occurrences were too small to be mapped (small patch ecosystems such as springs or bluff faces, etc.) at the 90 m spatial resolution. The datasets used to produce the new ecosystems maps, and the new ecosystems datalayer itself, are freely available online.⁵ The ecosystem datalayer is vertically coherent with the biophysical settings datalayers, such that for any 90 m pixel in Africa, the values for the most probable vegetation macrogroup (ecosystem) occurring in that pixel, as well as its landform type, lithology, and bioclimate region are known and accessible. Ideally, an extensive field campaign to assess the accuracy of the resultant mapped vegetation types as well as the physical environment characterizations would be conducted; however, such a continental accuracy assessment is outside the scope of this current effort.

We are confident that improvements in the approach could be realized from focused new investments in data inputs and methodological development. It is hoped that in addition to the improvement of the vegetation classification, the African landscape ecology and ecosystem geography community will assess both the accuracy and utility of these datasets at regional, national, and local scales, and suggest improvements to the overall approach.



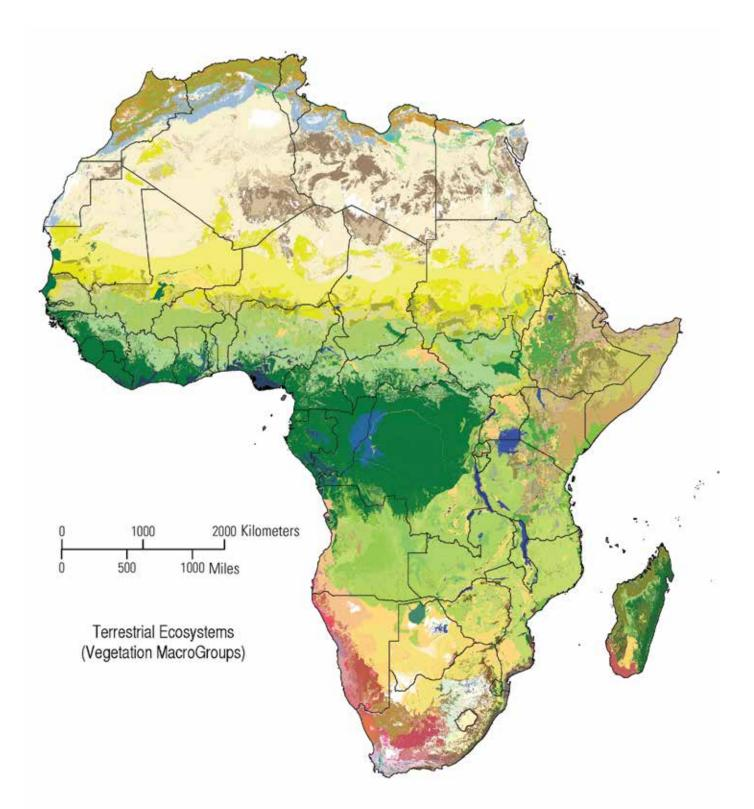


Figure 9 – Legend for terrestrial ecosystems map, preceding page

1.A Tropical Forest

1.A Tropical Forest	
1.A.1.Fe.1-Madagascar Western Dry Forest	2.A.5.Pm.1-Date Palm Oasis
1.A.1.Fe.2-Madagascar Tapia Forest	2.A.5.Pm.2-Northern African Alluvial Wash & Riparian Vegetation
1.A.1.Ff.2-Eastern African Coastal Dry Semi-Deciduous Forest	2.A.5.Pm.4-Sahelian Riparian Forest
1.A.1.Fg.1-Albany Subtropical Thicket	2.A.5.Pm.5-Northern African Flooded Riparian Woodland
1.A.1.Fh.2-Maputaland Sand Forest	2.A.5.Pm.6-Northern African Riparian Phreatophyte Vegetation
1.A.1.Fh.3-Zambesian Cryptosepalum Dry Forest	2.B Temperate Grassland & Shrubland
1.A.2.Fd.1-Guineo-Congolian Evergreen Rainforest	2.B.1.Fh.1-Fynbos
1.A.2.Fd.3-Guineo-Congolian Semi-Deciducus Rainforest	2.B.1.Fh.2-Renosterveld
1.A.2.Fd.4-Guineo-Congolian Littoral Rainforest	2.B.1.Fh.3-Strandveld
1.A.2.Fe.1-Eastern Madagascar Lowland Rainforest	2.B.1.Pk.1-Mediterranean Montane Scrub
	2.B.1.Pk.2-Mediterranean Lowland Scrub
1.A.2.Fe.2-Eastern Madagascar Subhumid Forest	2.B.2.Fm.1-Drakensberg Grassland
1.A.2.Fe.3-Western Madagascar Subhumid Forest	
1.A.2.Fe.4-Western Madagascar Humid Forest	2.B.2.Fm.2-Dry Highveld Grassland
1.A.2.Fe.5-Madagascar Evergreen Littoral Forest	2.B.2.Fm.3-Moist Highveld Grassland
1.A.2.Ff.1-Eastern African Lowland Semi-Evergreen Forest	2.B.2.Fm.4-Sub-Escarpment Grassland
1.A.2.Ff.2-Central Indian Ocean Coastal Forest	2.B.6.Fd.1-African Temperate Freshwater Marsh
1.A.2.Ff.3-Southern Indian Ocean Coastal Forest	2.B.6.Fd.2-African Temperate Vernal Pool
1.A.2.Ff.4-Southern African Scarp Forest	2.B.7.Fg.1-African Cape Coastal Salt Marsh
1.A.3.Fd.1-Eastern African Dry Evergreen Montane Forest	2.B.7.Fh.1-Tropical African Coastal Salt Marsh
1.A.3.Ff.1-Eastern Madagascar Montane Forest	2.B.7.Fi.1-Eastern African Salt Marsh
1.A.3.Ff.4-Moist Evergreen Montane Forest	2.B.7.Fj.1-Etosha Salt Pan
1.A.4.Fe.1-Uapaca guineensis Swamp Forest	2.B.7.Fj.2-Kalahari Salt Pan
1.A.4.Fe.2-Makaranga Swamp Forest	2.B.7.Fj.3-Bushmanland-Highveld Salt Pan
1.A.4.Ff.1-Zululand-Mozambique Coastal Swamp Forest	2.B.7.Fj.4-Lowveld-Limpopo Salt Pan
	2.B.7.Pr.1-Saharan Mediterranean Salt Pan
1.A.4.Fg.1-Antostema - Alstoneia Swamp Forest	2.B.7.Pr.2-Somalia-Masai Salt Pan
1.A.4.Fg.2-Raffia Swamp	2.B.7.Ps.1-Mediterranean Coastal Salt Marsh
1.A.4.Fg.3-Central Congo Basin Swamp Forest	3.A Warm Desert & Semi-Desert
1.A.4.Fh.1-Western African Non-Riverine Swamp Forest	Woodland, Scrub & Grassland
1.A.5.Ua.1-Atlantic Ocean Mangrove	3.A.2.Fc.1-Richtersveld
1.A.5.Wb.1-Indian Ocean Mangrove	3.A.2.Fc.2-Namagualand Hardeveld
1.B Temperate Forest	3.A.2.Fc.3-Namagualand Sandveld
1.B.1.Fe.1-Southern Afrotemperate Forest	3.A.2.Fc.4-Knersvlakte
1.B.1.Fe.2-Northern Afrotemperate Forest	3.A.2.Fc.5-Trans-Escarpment Succulent Karoo
1.B.1.Fe.3-Southern Mistbelt Forest	3.A.2.Fc.7-Sperregebied Succulent Karoo
1.B.1.Fe.4-Northern Mistbelt Forest	3.A.2.Fd.1-Madagascar Southwestern Coastal Bushland
1.B.1.Ph.1-Mediterranean Lowland Mixed Forest	3.A.2.Fd.2-Madagascar Southwestern Dry Forest-Thicket
1.B.1.Ph.2-Northern African Pinus / Quercus Forest & Woodland	3.A.2.Fe.1-Eastern African Bushland & Thicket
1.B.1.Ph.3-Mediterranean montane coniferous forest	3.A.2.Fe.2-Eastern African Semi-Desert Scrub
1.B.3.Fe.1-Fynbos Flooded Riparian Thicket	3.A.2.Fe.3-Eastern African Acacia Woodland
1.B.3.Ff.1-Southern African Riparian Phreatophyte Vegetation	3.A.2.Fe.4-Eastern African Acacia - Commiphora Woodland
2.A Tropical Grassland, Savanna & Shrubland	3.A.2.Fh.1-Bushmanland Semi-Desert Scrub & Grassland
2.A.1.Fl.2-Western African Mesic Woodland & Grassland	3.A.2.Fh.2-Upper Karoo Semi-Desert Scrub & Grassland
	3.A.2.Fh.3-Lower Karoo Semi-Desert Scrub & Grassland
2.A.1.Ff.3-Gabono-Congolian Mesic Woodland & Grassland	3.A.2.Fh.4-Southern Namibian Semi-Desert Scrub & Grassland
2.A.1.Fg.1-Dry Combretum - Mixed Woodland & Savanna	3.A.2.Fh.5-Pro-Namib Semi-Desert Scrub
2.A.1.Fg.2-Dry Acacia Woodland & Savanna	3.A.2.Fh.6-Kaokoveld Semi-Desert Scrub
2.A.1.Fg.3-Dry Acacia - Terminalia - Combretum Woodland & Savar	3.A.2.Fi.1-Gariep Desert
2.A.1.Fg.4-Southern Kalahari Dunefield Woodland & Savanna	3.A.2.Fi.2-Southern Namib Desert
2.A.1.Fg.5-Kalahari Carnel Thorn Woodland & Savanna	3.A.2.Fi.4-Northern Namib Desert
2.A.1.Fh.1-Limpopo Mopane	3.A.2.Pf.1-North Sahel Herbaceous Steppe
2.A.1.Fh.2-Zambezi Mopane	3.A.2.Pf.2-North Sahel Shrubland Steppe & Grassland
2.A.1.Fh.3-Namibia-Angola Mopane	3.A.2.Pf.3-North Sahel Treed Steppe & Grassland
2.A.1.Fi.1-Sudano-Sahelian Herbaceous Savanna	3.A.2.Pg.1-Mountainous Saxicolous Grassland
2.A.1.Fi.2-Sudano-Sahelian Shrub Savanna	3.A.2.Pg.2-Saharan Herbaceous Steppe
2.A.1.Fi.3-Sudano-Sahelian Treed Savanna	3.A.2.Pg.3-Saharan Shrub Steppe
2.A.1.Fn.1-Wet Miombo	3.A.2.Pg.4-Saharan Sandy Grassland
2.A.1.Fn.2-Dry Miombo	3.A.2.Pj.1-Saharan Desert Pavement
2.A.1.Fn.3-Baikiaea Woodland & Savanna	3.A.2.Pj.2-Saharan Desert Rock Outcrop
2.A.1.Fo.1-Moist Combretum - Terminalia Woodland & Savanna	3.A.2.Pj.3-Saharan Desert Rock Outcop 3.A.2.Pj.3-Saharan Desert Dune & Sand Plain
2.A.1.Fo.2-Moist Combretum - terminalia Woodland & Savanna 2.A.1.Fo.2-Moist Acacia - (Combretum) Woodland & Savanna	
2.A.1.Fp.1-Madagascar Plateau Woodland & Grassland	6.A Tropical Rock Vegetation
	6.A.1.Fc.2-Atlantic African Coastal Dune
2.A.1.Fq.1-Malagasy Subhumid Woodland & Savanna	6.A.1.Fc.7-African Tropical Dune Vegetation
2.A.2.Fe.2-Afro-Alpine Moorland	6.B Mediterranean, Temperate Rock Vegetation
2.A.2.Fe.3-Alfromontane Grassland	6.B.2.Fd.2-African Temperate Dune Vegetation
2.A.2.Fj.1-Malagasy Montane Scrub	6.B.2.Pe.1-Northern African Mediterranean Alpine Rock & Scree
2.A.5.Fc.1-African Tropical Freshwater Marsh (Dembos)	Mistor
2.A.5.Fc.4-African Temperate Moorland	Water
2.A.5.Fd.1-Okavango-Cuvelai Phreatophyte Vegetation	

Conclusion

This classification and map of the ecosystems of the entire African continent represents the most current and finest spatial and thematic resolution characterization of African vegetation in its biophysical context available today. Each of these ecosystem types is distributed on the landscape in multiple occurrences, and this patch-level mapping of repeating ecosystem units distinguishes the effort from coarser resolution ecoregion maps with essentially single, large polygon occurrences. The environmental datalayers created to model ecosystem distributions were derived from data, and used standardized algorithms from a larger global ecosystem mapping initiative under the GEOSS intergovernmental protocol.

The new ecosystem map for the continent has considerable potential utility for conservation priority setting. A gap analysis of the types and amounts of ecosystems currently represented in the protected area network of Africa is straightforward. Moreover, if the conservation of some percentage of the distribution of all unique terrestrial ecosystems in Africa is a conservation goal, this new ecosystems map could be used to design a portfolio of conservation areas that achieves the ecosystems representation goal. The map may also be suitable for use in climate change impacts studies which focus on the relationship between climate variability and ecosystem condition and distribution. Other types of impacts studies (fire, invasive species, agricultural expansion, etc.) could incorporate the new ecosystems data as well. The map may also have considerable utility for assessing carbon stocks and vegetative carbon sequestration potential.

Moreover, as the primary provisioning units of ecosystem goods and services (food, fiber, fuel, carbon sequestration, water provisioning and quality, etc.), these mapped ecosystems also have potential for spatially explicit studies of the economic and social value of ecosystem services in Africa.

We anticipate continued refinement of the classification and map as feedback is received on the accuracy and utility of these products, and we are grateful for that feedback.

Acknowledgments

We are very grateful for the support of the administration and technical staff of the Regional Center for Mapping of Resources for Development (RCMRD), in Nairobi, Kenya, where two expert workshops were conducted. In particular, we thank Dr. Hussein Farah, Dr. Tesfaye Korme, and Dr. Andre Kooiman, for their diplomacy, hospitality and general support. Anne Kingori was exceedingly thorough, helpful, and kind in overseeing logistical and financial arrangements, as was Gwen Artis of NASA SERVIR and Wanda Vancampen of USGS. The work was funded by the US Agency for International Development (USAID) in a grant through the Department of Interior, International Technical Assistance Program (ITAP) (agreement number RU7W0365), and we thank Carrie Stokes of USAID for providing that critical support, and Barbara Pitkin at ITAP for funds management. We are thankful for helpful reviews from Dr. Jonathan Smith, Dr. Michael Foose and Peter Chirico of the USGS. Any use of trade, product, or firm names is for descriptive purposes only and does not imply endorsement by the U.S. Government.

Notes

- 1. http://www.earthobservations.org/documents/work%20plan/GEO%202012-2015%20Work%20Plan_Rev2.pdf
- 2. http://www.earthobservations.org/documents/10-Year%20Plan%20Reference%20Document.pdf
- 3. http://rmgsc.cr.usgs.gov/outgoing/ecosystems/AfricaData/
- FAO Africover Geomorphology/Landcover and Lithology Country Datasets 2003, 1:350,000, for Burundi, Eritrea, Kenya, Rwanda, Somalia, and Tanzania
 - South African Soil and Terrain (SOTERSAF) 2003, 1:250,000 to 1:2,500,000 for Angola, Botswana, Mozambique, Namibia, South Africa, Swaziland, and Zimbabwe;

Central African Soil and Terrain (SOTERCAF) - 2006, 1:1,000,000 to 1:2,000,000 for the Democratic Republic of the Congo;

Northeastern African Soil and Terrain (SOTERNAF) - 1998, 1:1,000,000 for Djibouti, Egypt, Ethiopia, Sudan, and Uganda;

Senegal Soil and Terrain (SOTWIS) - 2008, 1:1,000,000 for Senegal and Gambia;

Madagascar Simplified Geology, Royal Botanic Gardens, KEW - 1998, 1:1,000,000, and

Geologic Data Systems (GDS) Digital Geologic Map of the World: African Subset - 2008, 1:5,000,000.

5. http://rmgsc.cr.usgs.gov/outgoing/ecosystems/AfricaData/

References

- Bailey, R. 1998. Ecoregions: The Ecosystem Geography of the Oceans and the Continents. Springer-Verlag, New York, NY, USA. 192 pages.
- Bailey, R. 2009. Ecosystem Geography: From Ecoregions to Sites (2nd edition). Springer-Verlag, New York, NY, USA. 251 pages.
- Bicheron, P., Leroy, M., Brockmann, C., Kramer, U., Miras, B., Huci, M., Nino, F., Defourny, P., Vancutsem, C., Arino, O., Ranera, F., Petit, D., Amberg, V., Berthelot, B., and D. Gross, 2006. GLOBCOVER : A 300m global land cover product for 2005 using ENVISAT/MERIS time series, Proceedings of the Recent Advances in Quantitative Remote Sensing Symposium, Valencia, September 2006. Available online at <u>http://toyo.mediasfrance.org/?GLOBCOVER,157</u>.
- Breiman, L., J. Olshen, and C. Stone. 1984. Classification and Regression Trees. Chapman and Hill, New York, NY, USA. 359 pages.
- Burgess, N. D., D' Amico Hales, J. A., Underwood, E., Dinerstein, E., Olson, D., Schipper, J., Ricketts, T., Itoua, I., and K. Newman. 2004. Terrestrial Ecoregions of Africa and its Islands: A Conservation Assessment. Island Press, Washington, DC, USA. 501 pages.
- Comer, P., D. Faber-Langendoen, R. Evans, S. Gawler, C. Josse, G. Kittel, S. Menard, M. Pyne, M. Reid, K. Schulz, K. Snow, and J. Teague, 2003. Ecological Systems of the United States: A Working Classification of U.S. Terrestrial Systems. NatureServe, Arlington, VA, USA. 75 pages. (Also available online at http://www.natureserve.org/publications/usEcologicalsystems.jsp.)
- De'ath, G., and K. Fabricius. 2000. Classification and regression trees: A powerful yet simple technique for ecological analysis. Ecology, 81(11): 3178-3192.
- DuPuy, D. and J. Moat. 1998. Madagascar Simplified Geology (1:1,000,000). Royal Botanic Gardens, Kew. Available online at http://www.kew.org/gis/projects/madagascar/download.html.
- FAO (Food and Agriculture Organization). 1997. Africover land cover classification. Remote Sensing Center Series Number 70. FAO, Rome, Italy. 76 pages.
- FAO. 2003. Africover Geomorphology/Landform and Lithology Data of Burundi, Eritrea, Kenya, Rwanda, Somalia, and Tanzania. FAO, Rome, Italy. Available online at http://www.africover.org/.
- FAO, International Institute for Applied Systems Analysis (IIASA), World Soil Information Institute (ISRIC), Institute of Soil Science– Chinese Academy of Sciences (ISSCAS), and Joint Research Centre of the European Commission (JRC). 2009. Harmonized World Soil Database (version 1.1). FAO, Rome, Italy and IIASA, Laxenburg, Austria. Available online at <u>http://www.fao.org/nr/land/soils/harmonized-world-soil-database/en/</u>.
- FGDC (Federal Geographic Data Committee), 2008. National Vegetation Classification Standard, Version 2 FGDC-STD-005-2008 (version 2). Vegetation Subcommittee, Federal Geographic Data Committee, FGDC Secretariat, U.S. Geological Survey, Reston, VA, USA.
- Geologic Data Systems. 2008. Digital Geologic Map of the World. Denver, CO, USA. Available online at <u>http://www.geologicdata.com</u>.
- Hijmans, R., S. Cameron, J. Parra, P. Jones, and A. Jarvis. 2005. Very high resolution interpolated climate surfaces for global land areas. International Journal of Climatology, 25, 1965-1978.
- Kruckeberg, A. 2002. Geology and Plant Life: The Effects of Landforms and Rock Types on Plants. University of Washington Press, Seattle, WA, USA. 362 pages.
- Lillesø, J., P. van Breugel, R. Kindt, M. Bingham, S. Demissew. C.

Dudley, I. Friis, F. Gachathi, J. Kalema, F. Mbago, V. Minani, H. Moshi, J. Mulumba, M. Namaganda, H. Ndangalasi, C. Ruffo, R. Jamnadass, and L. Gaudal. 2011. Potential natural vegetation of eastern Africa. Volume 1: The Atlas. Forest and Landscape Working Paper 61-2011. University of Copenhagen, Hørsholm, Denmark. 142 pages.

- Lowry, J., R. Ramsey, K. Thomas, D. Schrupp, T. Sajwaj, J. Kirby, E. Waller, S. Schrader, S. Falzarano, L. Langs, G. Manis, C. Wallace, K. Schulz, P. Comer, K. Pohs, W. Rieth, C. Velasquez, B. Wolk, W. Kepner, K. Boykin, L. O'Brian, D. Bradford, B. Thompson, and J. Prior-Magee. 2007. Mapping moderate-scale land-cover over very large geographic areas within a collaborative framework: A case study of the Southwest Regional Gap Analysis Project (SWReGAP). Remote Sensing and Environment 108: 59-73.
- Mayaux, P., H. Eva, J. Gallego, A. Strahler, M. Herold, S. Agrawal, S. Naumov, E. DeMiranda, C. DiBella, C. Ordoyne, Y. Kopin, and P. Roy. 2006. Validation of the global land cover 2000 map. IEEE Transactions on Geoscience and Remote Sensing, 44(7): 1728-1739.
- Mucina, L., and M. Rutherford. 2006. The Vegetation of South Africa, Lesotho and Swaziland. South African National Biodiversity Institute (SANBI), Pretoria, South Africa. 807 pages.
- Mueller-Dombois, D., and H. Ellenberg . 1974. Aims and Methods of Vegetation Ecology. John Wiley and Sons, New York, NY, USA. 547 pages.
- Rivas-Martinez, S. and S. Rivas y Saenz. 2009. Synoptical Worldwide Bioclimatic Classification System. Centro de Investigaciones Fitosociologicas. Available online at <u>http://www.globalbioclimatics.org/</u> <u>book/namerica2/table.htm</u>.
- Sayre, R., A. Yanosky, and D. Muchoney. 2007. Mapping global ecosystems; The GEOSS (Global Earth Observation System of Systems) approach, in Group on Earth Observations Secretariat, ed., The Full Picture. Tudor Rose, Leicester, UK. 231–232. (Also available online at http://www.earthobservations.org/docs_pub.shtml.)
- Sayre, R., J. Bow, C. Josse, L. Sotomayor, and J. Touval. 2008. Terrestrial ecosystems of South America, chap. 9 of Campbell, J.C., Jones, K.B., Smith, J.H., and M.T. Koeppe, eds., North America Land Cover Summit. Association of American Geographers, Washington, DC, USA. 131–152. (Also available online at <u>http://www.aag.org/nalcs/</u>.)
- Sayre, R., P. Comer, H. Warner, and J. Cress. 2009. A new map of standardized terrestrial ecosystems of the conterminous United States: U.S. Geological Survey Professional Paper 1768. 17 pages. (Also available online at <u>http://pubs.usgs.gov/pp/1768</u>.)
- Takhtajan, A. 1986. Floristic Regions of the World. University of California Press, Berkeley, CA, USA. 522 pages.
- True, D. 2002. Landforms of the Lower Mid-West. Missouri Resource Assessment Partnership. MoRAP Map Series MS-2003-001 (1:1,500,000). Available online at <u>http://morap.missouri.edu/Posters.</u> <u>aspx</u>.
- Udvardy, M. 1975. A Classification of the Biogeographical Provinces of the World. IUCN Occasional Paper No. 18, prepared as a contribution to UNESCO's Man and the Biosphere (MAB) Program, Project No.
 8. International Union for the Conservation of Nature and Natural Resources, Morges (now Gland), Switzerland. 49 pages.
- White, F. 1983. The Vegetation of Africa: A Descriptive Memoir to Accompany the UNESCO/AETFAT/UNSO Vegetation Map of Africa (3 Plates, Northwestern Africa, Northeastern Africa, and Southern Africa, 1:5,000,000). UNESCO, Paris, France. 356 pages.

Appendix – Draft Vegetation and Ecosystem Classification for Africa

1 Forest to Open Woodland

A.1 Tropical Seasonally Dry Forest	
1.A.1.Fe Malagasy Dry Deciduous & Evergreen Forest & Woodland	
1.A.1.Fe.1-Madagascar Western Dry Forest	
1.A.1.Fe.2-Madagascar Tapia Forest	
1.A.1.Ff Eastern African Dry Semi-Deciduous Forest	
1.A.1.Ff.1-Eastern African Dry Semi-Deciduous Forest	
1.A.1.Ff.2-Eastern African Coastal Dry Semi-Deciduous Fo	orest
1.A.1.Fg Albany Subtropical Thicket	
1.A.1.Fg.1-Albany Subtropical Thicket	
1.A.1.Fh Southern African Dry Tropical Forest	
1.A.1.Fh.1-Richtocephalum Dry Forest*	
1.A.1.Fh.2-Maputaland Sand Forest	
1.A.1.Fh.3-Zambesian Cryptosepalum Dry Forest	
A.2 Tropical Lowland Humid Forest	
1.A.2.Fd Guineo-Congolian Evergreen & Semi-Evergreen Rainforest	
1.A.2.Fd.1-Guineo-Congolian Evergreen Rainforest	
1.A.2.Fd.2-Guineo-Congolian Semi-Evergreen Rainforest*	
1.A.2.Fd.3-Guineo-Congolian Semi-Deciduous Rainforest	
1.A.2.Fd.4-Guineo-Congolian Littoral Rainforest	
1.A.2.Fe Malagasy Evergreen & Semi-Evergreen Forest	
1.A.2.Fe.1-Eastern Madagascar Lowland Rainforest	
1.A.2.Fe.2-Eastern Madagascar Subhumid Forest	
1.A.2.Fe.3-Western Madagascar Subhumid Forest	
1.A.2.Fe.4-Western Madagascar Humid Forest	
1.A.2.Fe.5-Madagascar Evergreen Littoral Forest	
1.A.2.Ff Eastern & Southern African Lowland Evergreen & Semi-Evergreen Forest	
1.A.2.Ff.1-Eastern African Lowland Semi-Evergreen Fores	t
1.A.2.Ff.2-Central Indian Ocean Coastal Forest	
1.A.2.Ff.3-Southern Indian Ocean Coastal Forest	
1.A.2.Ff.4-Southern African Scarp Forest	
1.A.2.Ff.5-Zimbabwean-Malawian Subtropical Forest*	
1.A.2.Ff.6-Eastern Arc Subtropical Forest*	
1.A.2.Ff.7-Somalia-Masai Coastal Maritime Forest*	
A.3 Tropical Montane Humid Forest	
1.A.3.Fd Afromontane Dry Forest	
1.A.3.Fd.1-Eastern African Dry Evergreen Montane Forest	
1.A.3.Ff Afromontane Moist Forest	
1.A.3.Ff.1-Eastern Madagascar Montane Forest	
1.A.3.Ff.2-Afromontane Mesic Forest*	
1.A.3.Ff.3-Entandrophragma - Newtonia - Parinari Forest*	
1.A.3.Ff.4-Moist Evergreen Montane Forest	
A.4 Tropical Flooded & Swamp Forest	
1.A.4.Fe Eastern African Swamp Forest	

1.A.4.Ff Southern African Swamp Forest
1.A.4.Ff.1-Zululand-Mozambigue Coastal Swamp Forest
1.A.4.Fg Guineo-Congolian Swamp Forest
1.A.4.Fg.1-Antostema - Alstoneia Swamp Forest
1.A.4.Fg.2-Raffia Swamp
1.A.4.Fg.3-Central Congo Basin Swamp Forest
1.A.4.Fh Sahelian Swamp Forest
1.A.4.Fh.1-Western African Non-Riverine Swamp Forest
1.A.4.Fh.2-Uapaca heudelotii Forest*
1.A.4.Fh.3-West African Mitragyna Riverine Forest*
1.A.4.Fh.4-Acacia Seasonally Flooded*
,
1.A.5 Mangrove
1.A.5.Ua Atlantic & Caribbean & East Pacific Mangrove
1.A.5.Ua.1-Atlantic Ocean Mangrove
1.A.5.Wb Indo-West Pacific Mangrove
1.A.5.Wb.1-Indian Ocean Mangrove
1.B Temperate & Boreal Forest
1.B.1 Warm Temperate Forest
1.B.1.Fe Southern African Warm Temperate Evergreen Forest
1.B.1.Fe.1-Southern Afrotemperate Forest
1.B.1.Fe.2-Northern Afrotemperate Forest
1.B.1.Fe.3-Southern Mistbelt Forest
1.B.1.Fe.4-Northern Mistbelt Forest
1.B.1.Ph Northern African Mediterranean Forest
1.B.1.Ph.1-Mediterranean Lowland Mixed Forest
1.B.1.Ph.2-Northern African Pinus / Quercus Forest & Woodland
1.B.3 Temperate Flooded & Swamp Forest
1.B.3.Fe Fynbos Riparian Thicket
1.B.3.Fe.1-Fynbos Flooded Riparian Thicket
1.B.3.Ff Southern African Riparian Phreatophyte Vegetation
1.B.3.Ff.1-Southern African Riparian Phreatophyte Vegetation
Shrubland & Grassland
2.A Tropical Grassland, Savanna & Shrubland
2.A.1 Tropical Lowland Grassland, Savanna & Shrubland
2.A.1. Ff West-Central African Mesic Woodland & Savanna
2.A.1.Fr.1-Central African Mesic Woodland & Grassland*
2.A.1.Fr.2-Western African Mesic Woodland & Grassland
2.A.1.Ff.3-Gabono-Congolian Mesic Woodland & Grassland
2.A.1.Fg Eastern & Southern African Dry Savanna & Woodland
2.A.1.Fg.1-Dry Combretum - Mixed Woodland & Savanna
2.A.1.Fg.2-Dry Acacia Woodland & Savanna
2.A.1.Fg.3-Dry Acacia - Terminalia - Combretum Woodland & Savanna
2.A.1.Fg.4-Southern Kalahari Dunefield Woodland & Savanna
2.A.1.Fg.5-Kalahari Camel Thorn Woodland & Savanna
2.A.1.Fh Mopane Savanna

2.A.1.Fh.2-Zambezi Mopane

~	-
1	т

2.A.1.Fh.3-Namibia-Angola Mopane	
2.A.1.Fi Sudano-Sahelian Dry Savanna	
2.A.1.Fi.1-Sudano-Sahelian Herbaceous Savanna	
2.A.1.Fi.2-Sudano-Sahelian Shrub Savanna	
2.A.1.Fi.3-Sudano-Sahelian Treed Savanna	
2.A.1.Fn Miombo & Associated Broadleaf Savanna	
2.A.1.Fn.1-Wet Miombo	
2.A.1.Fn.2-Dry Miombo	
2.A.1.Fn.3-Baikiaea Woodland & Savanna	
2.A.1.Fn.4-Southern African Broadleaf Savanna*	
2.A.1.Fn.5-Pericopsis Woodland & Savanna*	
2.A.1.Fo Eastern African Moist Woodland & Savanna	
2.A.1.Fo.1-Moist Combretum - Terminalia Woodland & Savanna	
2.A.1.Fo.2-Moist Acacia - (Combretum) Woodland & Savanna	
2.A.1.Fp Malagasy Dry Forest & Scrubland	
2.A.1.Fp.1-Madagascar Plateau Woodland & Grassland	
2.A.1.Fp.2-Madagascar Wooded Grassland-Bushland*	
2.A.1.Fq Malagasy Subhumid Woodland & Savanna	
2.A.1.Fq.1-Malagasy Subhumid Woodland & Savanna	
2.A.2 Tropical Montane Grassland & Shrubland	
2.A.2.Fe African Montane Grassland & Shrubland	
2.A.2.Fe.1-African Subalpine Grassland & Moorland*	
2.A.2.Fe.2-Afro-Alpine Moorland	
2.A.2.Fe.3-Afromontane Grassland	
2.A.2.Fj Malagasy Montane Thicket & Sclerophyllous Shrubland	
2.A.2.Fj.1-Malagasy Montane Scrub	
2.A.5 Tropical Freshwater Marsh, Wet Meadow & Shrubland	
2.A.5.Fc Tropical Herbaceous Swamp & Aquatic Vegetation	
2.A.5.Fc.1-African Tropical Freshwater Marsh (Dembos)	
2.A.5.Fc.2-Malagasy Tropical Freshwater Marsh*	
2.A.5.Fc.3-Sudano Tropical Riverine Marsh*	
2.A.5.Fc.4-African Temperate Moorland	
2.A.5.Fd Southern African Phreatophyte Vegetation	
2.A.5.Fd.1-Okavango-Cuvelai Phreatophyte Vegetation	
2.A.5.Fd.2-Eastern African Alluvial Wash*	
2.A.5.Fd.3-Karoo Flooded Riparian Woodland*	
2.A.5.Pm Northern African Phreatophyte Vegetation	
2.A.5.Pm.1-Date Palm Oasis	
2.A.5.Pm.2-Northern African Alluvial Wash & Riparian Vegetation	3 D
2.A.5.Pm.3-Western African Depressional Vegetation*	
2.A.5.Pm.4-Sahelian Riparian Forest	
2.A.5.Pm.5-Northern African Flooded Riparian Woodland	
2.A.5.Pm.6-Northern African Riparian Phreatophyte Vegetation	
2.A.5.Pm.7-Saharan Swamp Grassland*	
2.B Temperate & Boreal Grassland & Shrubland	
2.B.1 Mediterranean Scrub & Grassland	
2.B.1.Fh South African Cape Mediterranean Scrub	
2.B.1.Fh.1-Fynbos	
2.B.1.Fh.2-Renosterveld	
2.B.1.Fh.3-Strandveld	

2.B.1.Fh.4-Cape Thicket*
2.B.1.Pk Northern African Mediterranean Scrub
2.B.1.Pk.1-Mediterranean Montane Scrub
2.B.1.Pk.2-Mediterranean Lowland Scrub
2.B.1.PI Mediterranean Alpine Scrub & Herbaceous
2.B.1.Pl.1-Northern African Mediterranean Alpine Scrub & Herbaceous*
2.B.2 Temperate Grassland, Meadow & Shrubland
2.B.2.Fm Southern African Montane Grassland
2.B.2.Fm.1-Drakensberg Grassland
2.B.2.Fm.2-Dry Highveld Grassland
2.B.2.Fm.3-Moist Highveld Grassland
2.B.2.Fm.4-Sub-Escarpment Grassland
2.B.2.Fm.5-Southern Afromontane Grassland*
2.B.6 Temperate & Boreal Freshwater Marsh, Wet Meadow & Shrubland
2.B.6.Fd African Temperate Herbaceous Swamp & Aquatic Vegetation
2.B.6.Fd.1-African Temperate Freshwater Marsh
2.B.6.Fd.2-African Temperate Vernal Pool
2.B.7 Salt Marsh
2.B.7 Salt Marsh
2.B.7 Salt Marsh 2.B.7.Fg Southern African Temperate Coastal Marsh
2.B.7 Salt Marsh 2.B.7.Fg Southern African Temperate Coastal Marsh 2.B.7.Fg.1-African Cape Coastal Salt Marsh
2.B.7 Salt Marsh 2.B.7.Fg Southern African Temperate Coastal Marsh 2.B.7.Fg.1-African Cape Coastal Salt Marsh 2.B.7.Fg.2-Namib Sabkha Salt Marsh*
2.B.7 Salt Marsh 2.B.7.Fg Southern African Temperate Coastal Marsh 2.B.7.Fg.1-African Cape Coastal Salt Marsh 2.B.7.Fg.2-Namib Sabkha Salt Marsh* 2.B.7.Fh Tropical Coastal Salt Marsh
2.B.7 Salt Marsh 2.B.7.Fg Southern African Temperate Coastal Marsh 2.B.7.Fg.1-African Cape Coastal Salt Marsh 2.B.7.Fg.2-Namib Sabkha Salt Marsh* 2.B.7.Fh Tropical Coastal Salt Marsh 2.B.7.Fh.1-Tropical African Coastal Salt Marsh
2.B.7 Salt Marsh 2.B.7.Fg Southern African Temperate Coastal Marsh 2.B.7.Fg.1-African Cape Coastal Salt Marsh 2.B.7.Fg.2-Namib Sabkha Salt Marsh* 2.B.7.Fh Tropical Coastal Salt Marsh 2.B.7.Fh.1-Tropical African Coastal Salt Marsh 2.B.7.Fi Eastern African Salt Pan
2.B.7 Salt Marsh 2.B.7.Fg Southern African Temperate Coastal Marsh 2.B.7.Fg.1-African Cape Coastal Salt Marsh 2.B.7.Fg.2-Namib Sabkha Salt Marsh* 2.B.7.Fh Tropical Coastal Salt Marsh 2.B.7.Fh.1-Tropical African Coastal Salt Marsh 2.B.7.Fi Eastern African Salt Pan 2.B.7.Fi.1-Eastern African Salt Marsh
2.B.7 Salt Marsh 2.B.7.Fg Southern African Temperate Coastal Marsh 2.B.7.Fg.1-African Cape Coastal Salt Marsh 2.B.7.Fg.2-Namib Sabkha Salt Marsh* 2.B.7.Fh Tropical Coastal Salt Marsh 2.B.7.Fh.1-Tropical African Coastal Salt Marsh 2.B.7.Fi Eastern African Salt Pan 2.B.7.Fi.1-Eastern African Salt Marsh 2.B.7.Fj Southern African Salt Pan
2.B.7 Salt Marsh 2.B.7.Fg Southern African Temperate Coastal Marsh 2.B.7.Fg.1-African Cape Coastal Salt Marsh 2.B.7.Fg.2-Namib Sabkha Salt Marsh* 2.B.7.Fh Tropical Coastal Salt Marsh 2.B.7.Fh.1-Tropical African Coastal Salt Marsh 2.B.7.Fi Eastern African Salt Pan 2.B.7.Fj Southern African Salt Pan 2.B.7.Fj Southern African Salt Pan 2.B.7.Fj 1-Etosha Salt Pan
2.B.7 Salt Marsh 2.B.7.Fg Southern African Temperate Coastal Marsh 2.B.7.Fg.1-African Cape Coastal Salt Marsh 2.B.7.Fg.2-Namib Sabkha Salt Marsh 2.B.7.Fh Tropical Coastal Salt Marsh 2.B.7.Fh.1-Tropical African Coastal Salt Marsh 2.B.7.Fi Eastern African Salt Pan 2.B.7.Fj Southern African Salt Pan 2.B.7.Fj 1-Etosha Salt Pan 2.B.7.Fj 1-Etosha Salt Pan
2.B.7 Salt Marsh 2.B.7.Fg Southern African Temperate Coastal Marsh 2.B.7.Fg.1-African Cape Coastal Salt Marsh 2.B.7.Fg.2-Namib Sabkha Salt Marsh* 2.B.7.Fh Tropical Coastal Salt Marsh 2.B.7.Fh 1-Tropical African Coastal Salt Marsh 2.B.7.Fi Eastern African Salt Pan 2.B.7.Fj Southern African Salt Pan 2.B.7.Fj Southern African Salt Pan 2.B.7.Fj.1-Etosha Salt Pan 2.B.7.Fj.2-Kalahari Salt Pan 2.B.7.Fj.2-Kalahari Salt Pan
2.B.7 Salt Marsh 2.B.7.Fg Southern African Temperate Coastal Marsh 2.B.7.Fg 1-African Cape Coastal Salt Marsh 2.B.7.Fg 2-Namib Sabkha Salt Marsh* 2.B.7.Fh Tropical Coastal Salt Marsh 2.B.7.Fh 1-Tropical African Coastal Salt Marsh 2.B.7.Fi Eastern African Salt Pan 2.B.7.Fi 1-Eastern African Salt Marsh 2.B.7.Fj Southern African Salt Pan 2.B.7.Fj 1-Etosha Salt Pan 2.B.7.Fj 2-Kalahari Salt Pan 2.B.7.Fj.2-Kalahari Salt Pan 2.B.7.Fj.3-Bushmanland-Highveld Salt Pan 2.B.7.Fj.4-Lowveld-Limpopo Salt Pan
2.B.7 Salt Marsh 2.B.7.Fg Southern African Temperate Coastal Marsh 2.B.7.Fg.1-African Cape Coastal Salt Marsh 2.B.7.Fg.2-Namib Sabkha Salt Marsh* 2.B.7.Fh Tropical Coastal Salt Marsh 2.B.7.Fh.1-Tropical African Coastal Salt Marsh 2.B.7.Fi Eastern African Salt Pan 2.B.7.Fi I-Eastern African Salt Pan 2.B.7.Fj Southern African Salt Pan 2.B.7.Fj.1-Etosha Salt Pan 2.B.7.Fj.2-Kalahari Salt Pan 2.B.7.Fj.3-Bushmanland-Highveld Salt Pan 2.B.7.Fj.4-Lowveld-Limpopo Salt Pan 2.B.7.Pr Northern African Salt Pan
2.B.7 Salt Marsh 2.B.7.Fg Southern African Temperate Coastal Marsh 2.B.7.Fg.1-African Cape Coastal Salt Marsh 2.B.7.Fg.2-Namib Sabkha Salt Marsh 2.B.7.Fh Tropical Coastal Salt Marsh 2.B.7.Fh Tropical Coastal Salt Marsh 2.B.7.Fi Lastern African Coastal Salt Marsh 2.B.7.Fi Eastern African Salt Pan 2.B.7.Fj Southern African Salt Marsh 2.B.7.Fj.1-Etosha Salt Pan 2.B.7.Fj.2-Kalahari Salt Pan 2.B.7.Fj.3-Bushmanland-Highveld Salt Pan 2.B.7.Fj.4-Lowveld-Limpopo Salt Pan 2.B.7.Pr Northern African Salt Pan 2.B.7.Pr Northern African Salt Pan
2.B.7 Salt Marsh 2.B.7.Fg Southern African Temperate Coastal Marsh 2.B.7.Fg 1-African Cape Coastal Salt Marsh 2.B.7.Fg 2-Namib Sabkha Salt Marsh* 2.B.7.Fh Tropical Coastal Salt Marsh 2.B.7.Fh 1-Tropical African Coastal Salt Marsh 2.B.7.Fi Eastern African Salt Pan 2.B.7.Fj 1-Eastern African Salt Pan 2.B.7.Fj 1-Etosha Salt Pan 2.B.7.Fj 2-Kalahari Salt Pan 2.B.7.Fj 3-Bushmanland-Highveld Salt Pan 2.B.7.Fj 4-Lowveld-Limpopo Salt Pan 2.B.7.Pr Northern African Salt Pan 2.B.7.Pr.1-Saharan Mediterranean Salt Pan 2.B.7.Pr.2-Somalia-Masai Salt Pan

3 Desert & Semi-Desert

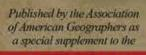
B. A	A Warm Desert & Semi-Desert Woodland, Scrub & Grassland
	3.A.2 Warm Desert & Semi-Desert Scrub & Grassland
	3.A.2.Fc Succulent Karoo
	3.A.2.Fc.1-Richtersveld
	3.A.2.Fc.2-Namaqualand Hardeveld
	3.A.2.Fc.3-Namaqualand Sandveld
	3.A.2.Fc.4-Knersvlakte
	3.A.2.Fc.5-Trans-Escarpment Succulent Karoo
	3.A.2.Fc.6-Rainshadow Valley Karoo
	3.A.2.Fc.7-Sperregebied Succulent Karoo
	3.A.2.Fd Madagascar Xeric Scrub & Grassland

3.A.2.Fd.1-Madagascar Southwestern Coastal Bushland 3.A.2.Fd.2-Madagascar Southwestern Dry Forest-Thicket 3.A.2.Fe Eastern African Xeric Scrub 3.A.2.Fe.1-Eastern African Bushland & Thicket 3.A.2.Fe.2-Eastern African Semi-Desert Scrub 3.A.2.Fe.3-Eastern African Acacia Woodland 3.A.2.Fe.4-Eastern African Acacia - Commiphora Woodland 3.A.2.Fh Nama Karoo Semi-Desert Scrub & Grassland 3.A.2.Fh.1-Bushmanland Semi-Desert Scrub & Grassland 3.A.2.Fh.2-Upper Karoo Semi-Desert Scrub & Grassland 3.A.2.Fh.3-Lower Karoo Semi-Desert Scrub & Grassland 3.A.2.Fh.4-Southern Namibian Semi-Desert Scrub & Grassland 3.A.2.Fh.5-Pro-Namib Semi-Desert Scrub 3.A.2.Fh.6-Kaokoveld Semi-Desert Scrub 3.A.2.Fi Namib-Gariep Desert 3.A.2.Fi.1-Gariep Desert 3.A.2.Fi.2-Southern Namib Desert 3.A.2.Fi.3-Namib Sand Sea 3.A.2.Fi.4-Northern Namib Desert 3.A.2.Pf North Sahel Semi-Desert Scrub & Grassland 3.A.2.Pf.1-North Sahel Herbaceous Steppe 3.A.2.Pf.2-North Sahel Shrubland Steppe & Grassland 3.A.2.Pf.3-North Sahel Treed Steppe & Grassland 3.A.2.Pf.4-Northern African Steppe 3.A.2.Pg Sahara Warm Desert Scrub & Grassland 3.A.2.Pg.1-Mountainous Saxicolous Grassland 3.A.2.Pg.2-Saharan Herbaceous Steppe 3.A.2.Pg.3-Saharan Shrub Steppe 3.A.2.Pg.4-Saharan Sandy Grassland

3.A.2.Pj Saharan Desert
3.A.2.Pj.1-Saharan Desert Pavement
3.A.2.Pj.2-Saharan Desert Rock Outcrop
3.A.2.Pj.3-Saharan Desert Dune & Sand Plain
3.A.2.Pj.4-Saharan Desert Rockland
6 Rock Vegetation
6.A Tropical Rock Vegetation
6.A.1 Tropical Cliff, Scree & Other Rock Vegetation
6.A.1.Fc African Tropical Cliff, Scree, Rock & Dune Vegetation
6.A.1.Fc.1-Central African Inselberg Vegetation
6.A.1.Fc.2-Atlantic African Coastal Dune
6.A.1.Fc.3-Malagasy Granite Outcrop Vegetation
6.A.1.Fc.4-Zimbabwean Inselberg Vegetation
6.A.1.Fc.5-Namibian Inselberg Vegetation
6.A.1.Fc.6-Western African Inselberg Vegetation
6.A.1.Fc.7-African Tropical Dune Vegetation
6.A.1.Fc.8-Sudano Rock Outcrop Sparse Vegetation*
6.B Mediterranean, Temperate & Boreal Rock Vegetation
6.B.2 Temperate & Boreal Cliff, Scree & Other Rock Vegetation
6.B.2.Fd African Temperate Cliff, Scree, Rock & Dune Vegetation
6.B.2.Fd.1-Southern African Temperate Inselberg Vegetation
6.B.2.Fd.2-African Temperate Dune Vegetation
6.B.2.Pe Mediterranean Alpine Rock & Scree
6.B.2.Pe.1-Northern African Mediterranean Alpine Rock & Scree
*Described type, but samples were insufficient to support mapping

Published by the Association of American Geographers as a special supplement to the





163

ret.

